From: noreply@feedback.planningportal.nsw.gov.au on behalf of Planning Portal - Department of Planning and Environment

To: DPE PS ePlanning Exhibitions Mailbox

Subject: Webform submission from: Activation Precincts SEPP and the Wagga Wagga master plan

Date: Tuesday, 29 September 2020 6:41:54 PM

Attachments: historic-wisdom-documents---bomen-industry-relocation-hub---1990-2010.pdf

Submitted on Tue, 29/09/2020 - 18:34

Submitted by: Anonymous Submitted values are:

Submission Type:I am making a personal submission

First Name: Last Name:

Name Withheld: Yes

Email: Suburb/Town & Postcode: Wagga Wagga 2650

Submission file:

historic-wisdom-documents---bomen-industry-relocation-hub---1990-2010.pdf


Submission: Congratulations on a comprehensive suite of background reports and plans. In respect of those earlier planners from the former Premiers Office, Department of Planning and Wagga Wagga City Council, recognition must be made of the initial work undertaken that originally identified Bomen as an Industrial Relocation Hub of regional and state significance during the early 1990s. The culmination of this work resulted in the production of the WISDOM Study and Model that formed the basis of justifying the Bomen Masterplan (2009) and subsequent zonings under Wagga LEP2010. A SEPP was canvased with NSW Planning during that time, however, the State considered that the model remain at a local level. Attached are screen shots of the relevant docs and plans. Edits are required to the historic timeline in Section 3.2 Historic Context of the Structure Plan doc to recognise an important step in defining the Bomen precinct and industry relocation planning model (WISDOM) that informed the Bomen Masterplan and LEP2010 zonings. The draft Masterplan and Discussion document should also include this reference the preface. Put in context, the SAP is now the next level of implementation to consolidate and build on this state significant project.

URL: https://pp.planningportal.nsw.gov.au/WaggaWaggaSAP

Historic Documents – Identification of Bomen, Wagga Wagga, as industry relocation hub.

Joint Venture by:

Business & Regional Development (NSW Premiers Office)
NSW Department of Planning
Wagga Wagga City Council
1990 - 1995



STRATEGIC PLANNING STUDY FOR INDUSTRIAL DEVELOPMENT

STAGE 2

WAGGA WAGGA CASE STUDY


PREPARED FOR WAGGA WAGGA CITY COUNCIL

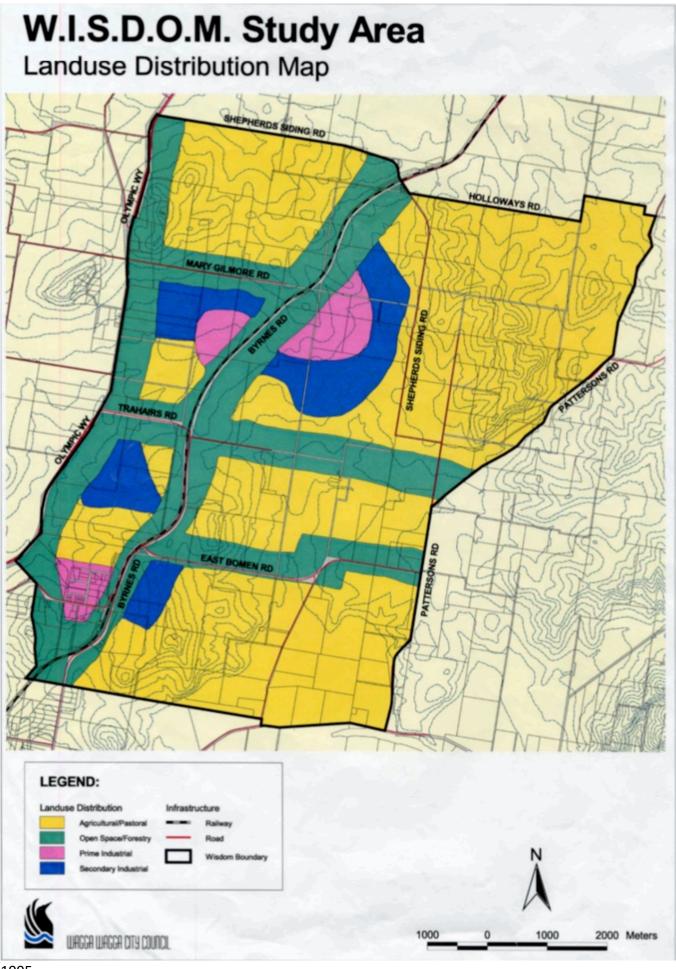
NSW DEPARTMENT OF STATE DEVELOPMENT NSW DEPARTMENT OF PLANNING

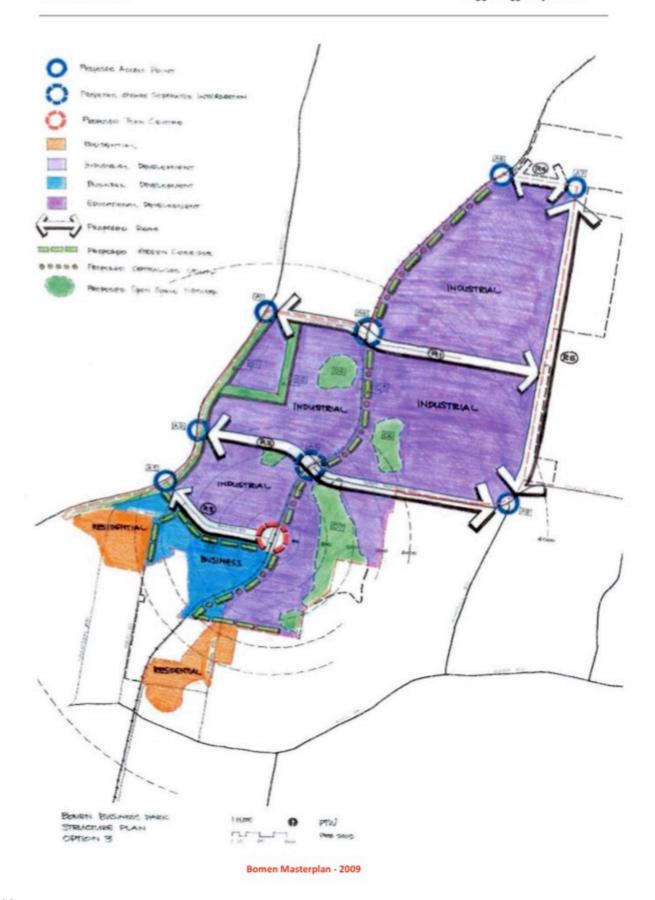
GUTTERIDGE HASKINS & DAVEY PTY LTD
(Incorporated in ACT)
Consulting Engineers • Environmental Scientists & Planners • Project Managers
39 Regent Street, RAILWAY SQUARE NSW 2000
Telephone: (02) 690 7070 Facsimile: (02) 698 1780

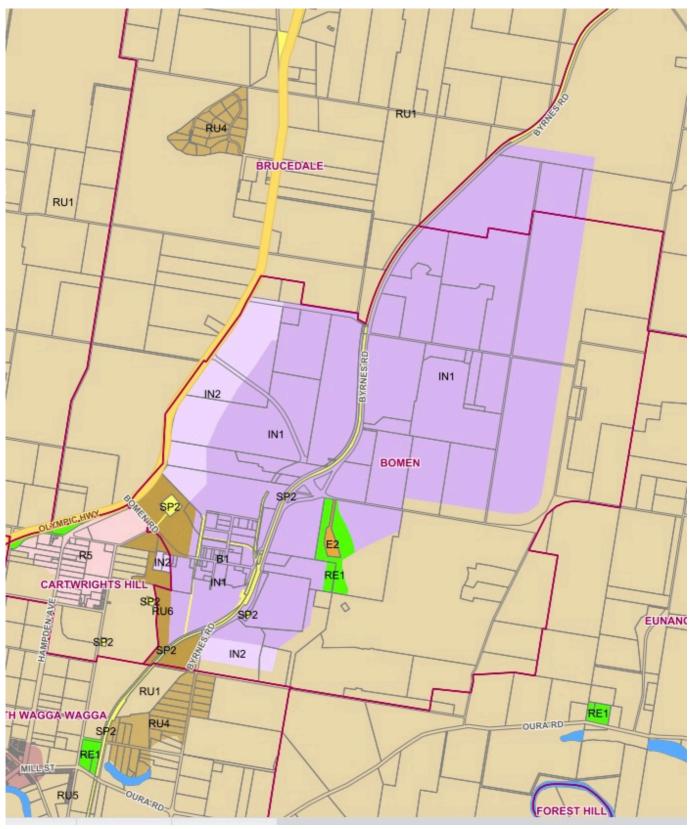
21 May 1993 213/023243/00 R2827











LEP 2010

Edit required to the historic timeline in Section 3.2 Historic Context of the Structure Plan doc to recognise an important step in defining the Bomen precinct and industry relocation planning model (WISDOM) that informed the Bomen Masterplan and LEP2010 zonings. The draft Masterplan and Discussion document should also include this reference the preface.



noreply@feedback.planningportal.nsw.gov.au on behalf of <u>Planning Portal - Department of Planning and Environment DPE PS ePlanning Exhibitions Mailbox</u>
Webform submission from: Activation Precincts SEPP and the Wagga Wagga master plan From:

To:

Subject:

Date: Tuesday, 29 September 2020 6:39:57 PM Attachments: solar-generating-facilities---fig-4-extract.pdf

Submitted on Tue, 29/09/2020 - 18:38

Submitted by: Anonymous Submitted values are:

Submission Type:I am making a personal submission

First Name: Last Name:

Name Withheld: Yes

Email:
Suburb/Town & Postcode: Wagga Wagga 2650

Submission file:

solar-generating-facilities---fig-4-extract.pdf

Submission: Can you clarify the purpose of the small parcel of land shown in Fig 4 of the Discussion Paper re solar sites. See attached pdf extract with site highlighted.

URL: https://pp.planningportal.nsw.gov.au/WaggaWaggaSAP

